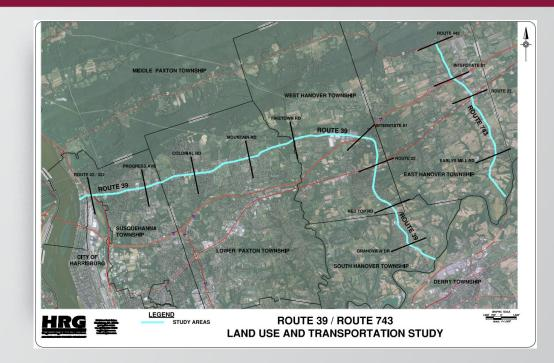




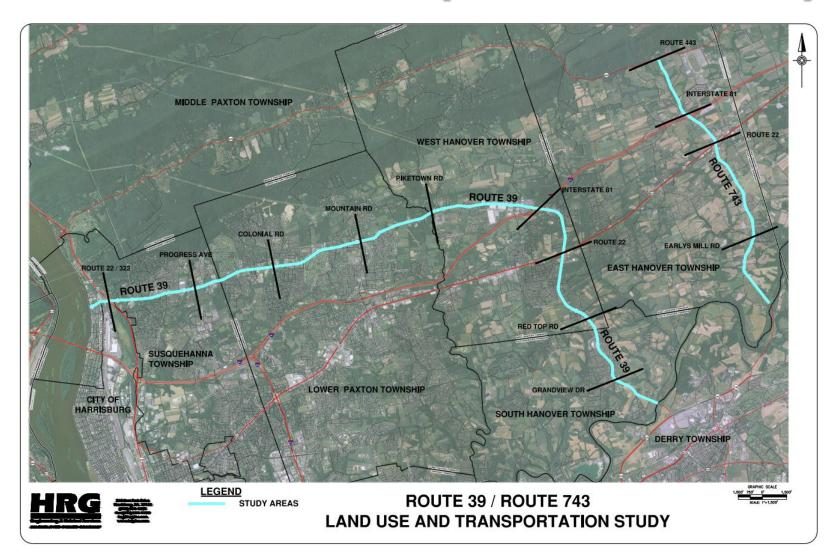


Route 39 and 743 Corridor Land Use & Transportation Study

Dauphin County Commissioners April 15, 2020



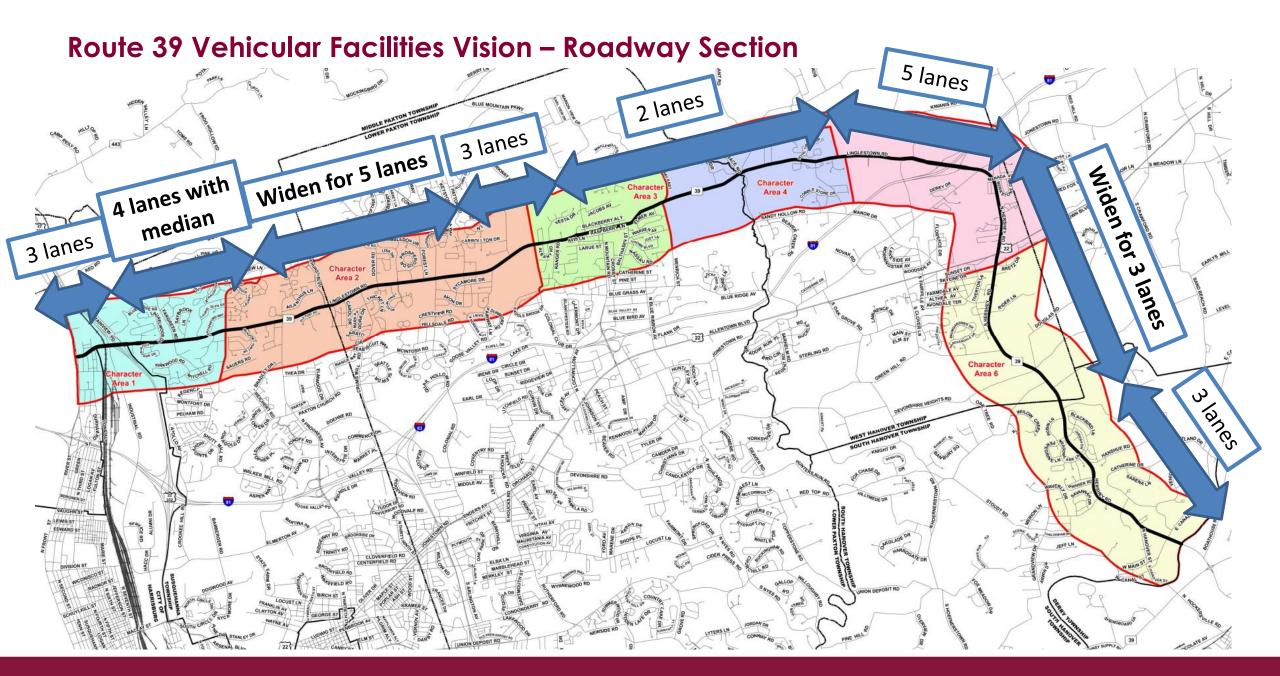
Route 39 and 743 Corridor Land Use & Transportation Study

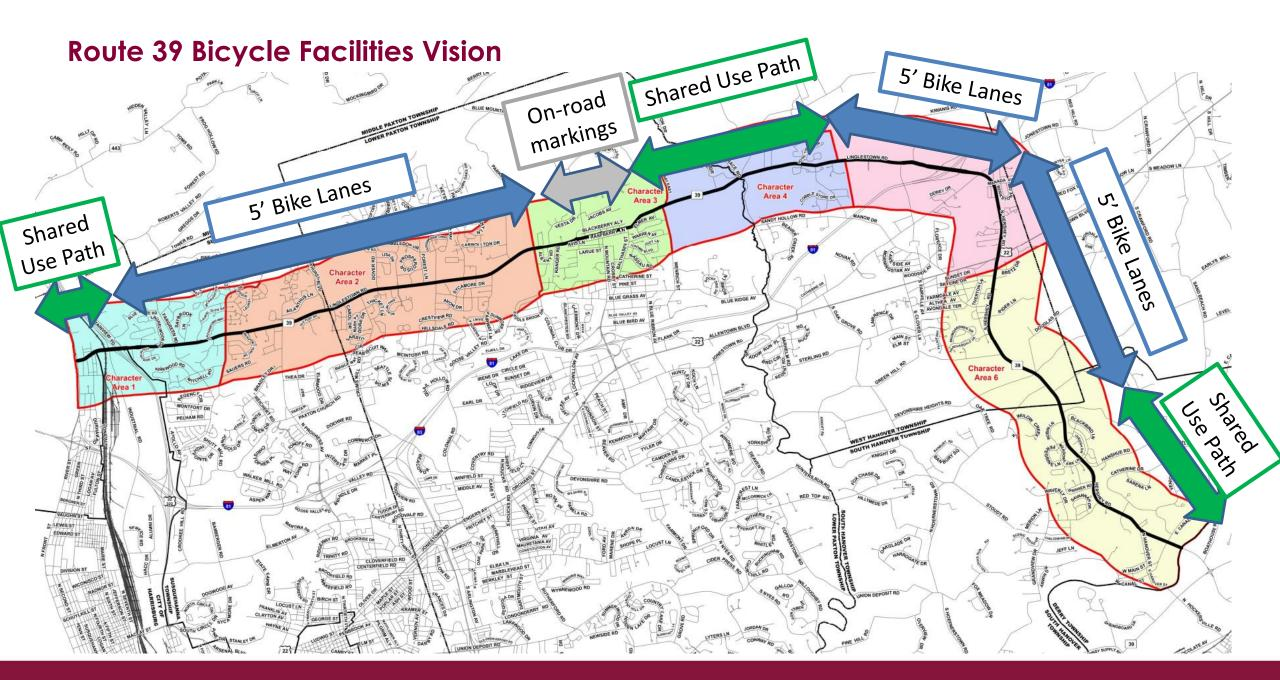


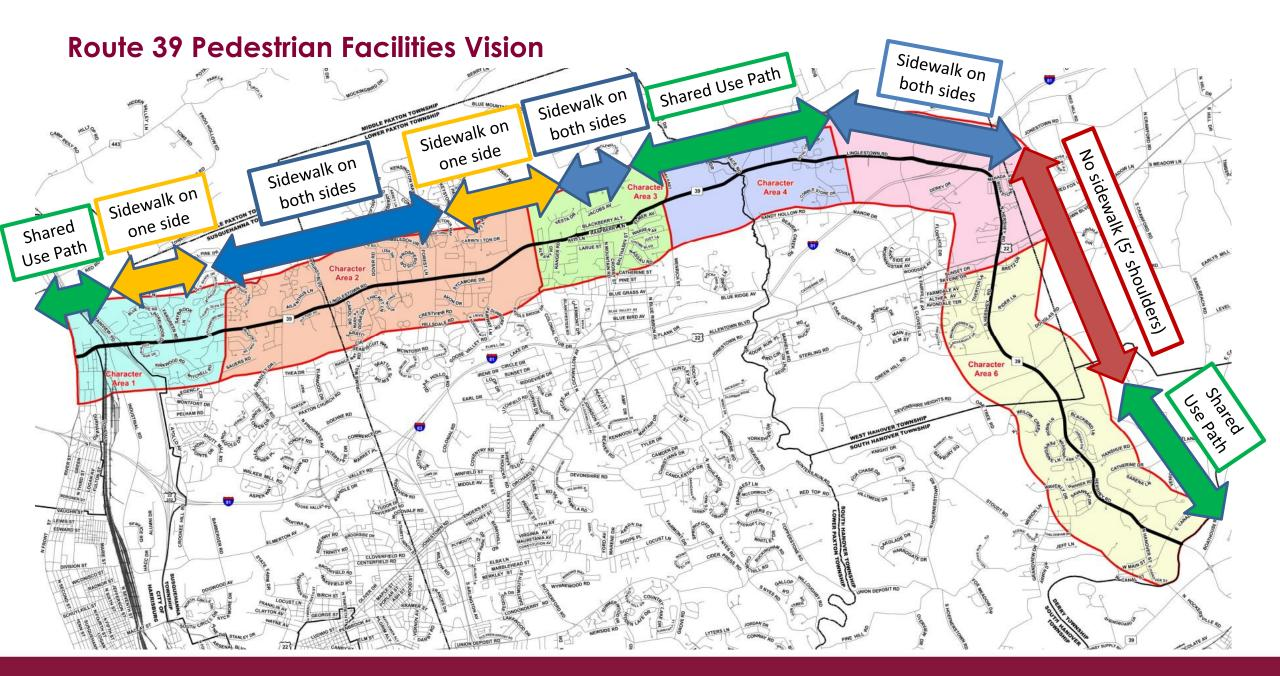
Corridor Vision

- Reduce congestion and delay
- Improve safety and efficiency
- Provide for multi-modal activity, especially bicycles and pedestrians
- Improve access management by limiting unsignalized access points
- Improve secondary roadway system
- Improve interconnectivity
- Preserve the functionality and character of the Linglestown Village
- Ongoing business activity
- Establish a consistent community theme
- Sustainable transportation recommendations to support proper growth
- Strategic implementation plan
- Ongoing collaboration between regional stakeholders









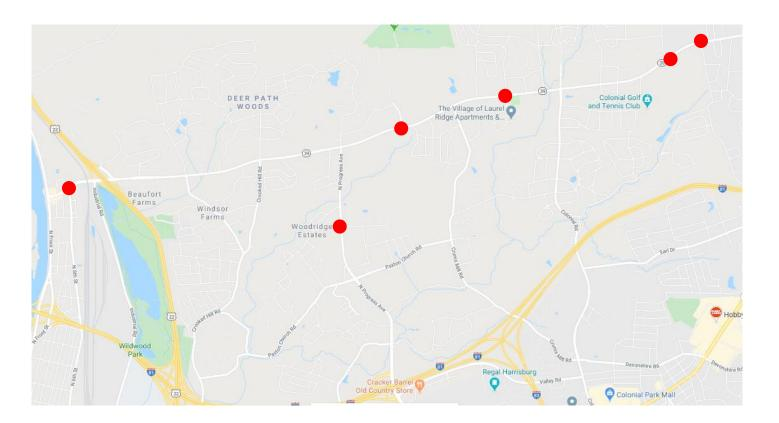
Potential Route 39 Roundabout Locations

Route 39 locations

- North 6th Street
- Oakhurst Boulevard
- Forest Hills Drive/ Ringneck Dr
- Colonial Club Dr
- Parkway West

Other location

• N Progress Ave and Thea Dr





Potential Route 743 Roundabout Locations

Route 743 locations

- Colt Drive
- South Meadow Lane
- Dairy Lane
- Early Mill Road
- East Canal Road

Other location

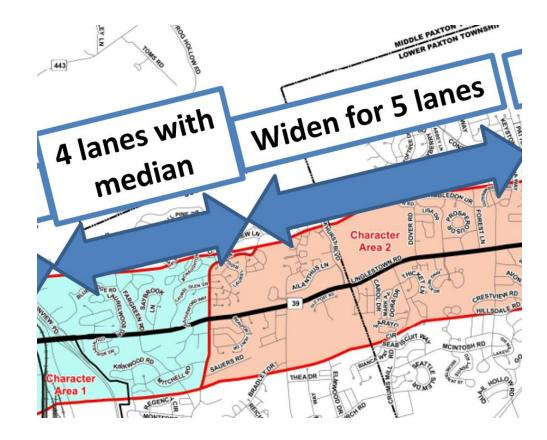
• Route 22 and Sandbeach Road





Route 39: Route 322 to Patton Road

- Construct a median from Route
 322 to Blue Mountain Commons
 - 4 travel lanes (2 through lanes each direction)
- Widen road from Blue Mountain
 Commons to Patton Road
 - 5 lanes (2 through lanes each direction and a two-way center left turn lane)





Sidewalk Along Progress Avenue

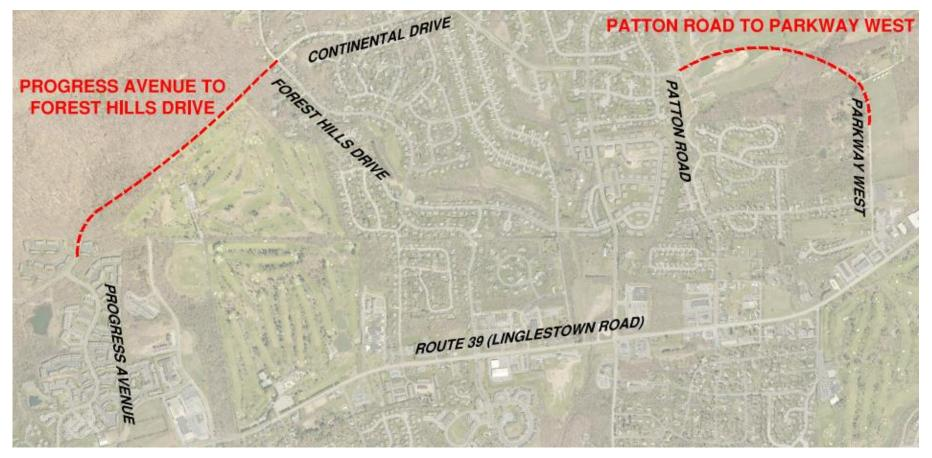




- Installing sidewalk only on the east side is the short term recommendation
- Installing sidewalk on both sides is the long term recommendation



Potential Connection of Continental Drive





Bicycle/Pedestrian Facilities Near Central Dauphin High School

- Balthaser Street to Wenrich Street
 - On-street pavement markings/sharrows
- Wenrich Street to Piketown Road
 - Shared-use path
- Central Dauphin High School to Manor Drive
 - Sidewalk on one side
 - Shoulder widening both sides for bike lane
- Manor Drive to Quality Circle
 - Shoulder widening both sides for bike lane



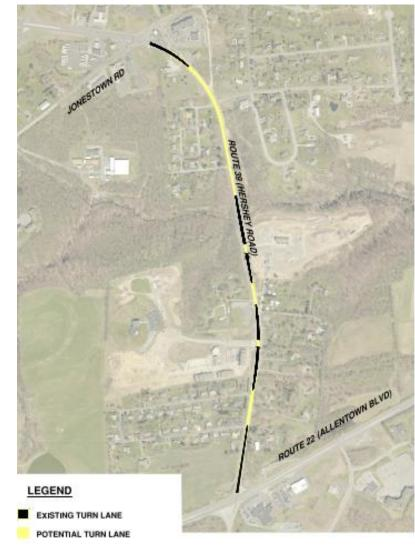
BUILDING RELATIONSHIPS.

DESIGNING SOLUTIONS.



Route 39: Jonestown Road to Route 22

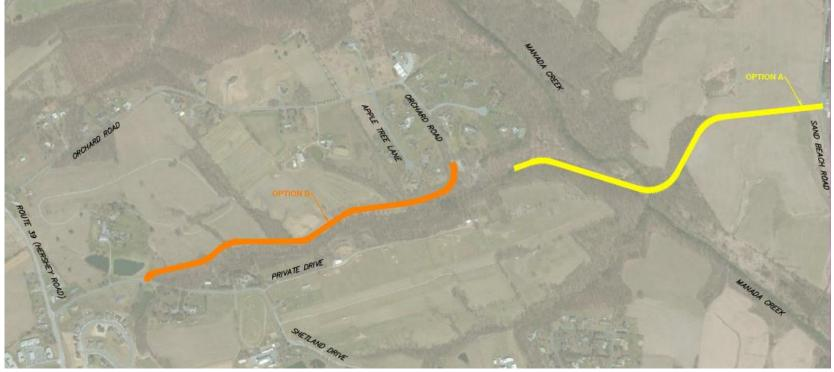
- Construct a center left turn lane





Alternate Access to Orchard Road

- Option A: Extend to Sand Beach Road
- Option B: Connect to Shetland Drive





Hayshed Road Extension From Route 39 to Red Top Road





Hanover Street Alternatives to Reduce Travel Speeds and Cut-Through Traffic

- Remove channelization
- Add right turn lane
- Slow traffic from Route 39 onto Hanover Street



LEGEND

POTENTIAL GRASS AREA

POTENTIAL ROADWAY



Recommended Off-Road Shared-Use Paths

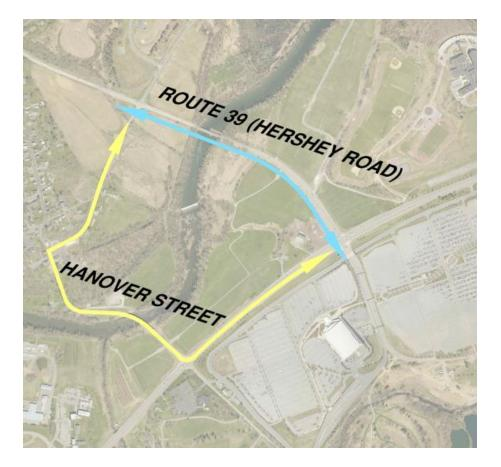
- The west side of Route 39 from Hanshue Road to Grandview Drive
- The east side of Route 39 from Patriot Way to Hanover Street





Bicycle Connectivity to Hershey

- Short Term Hanover Street
- Long Term Replace and widen Route 39 bridge





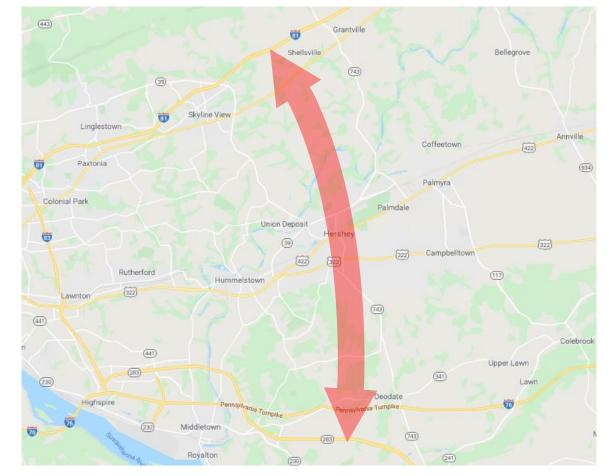
Additional Route 743 Considerations

- Traffic Calming
 - Signing Enhancements
 - Flashing Signals
 - Roundabouts
 - Enforcement
- Sight Distance concerns
 - Shakespeare House
 - Carriage Stop Bed & Breakfast
- Left Turn Lanes at Farmstead Farmers Market
- Limited-Access Connection



Potential I-81 to PA-283/Turnpike Connection

- Connection would reduce traffic volumes on PA-743 and PA-39
- Provides direct access to Hershey from Turnpike
- Would most likely occur from private funding





Upcoming Schedule

- May 2020 Distribute Final Plan for public review (30-day comment period)
- June 2020 Distribute Final Plan
- Ongoing Adoption and Enforcement by municipalities







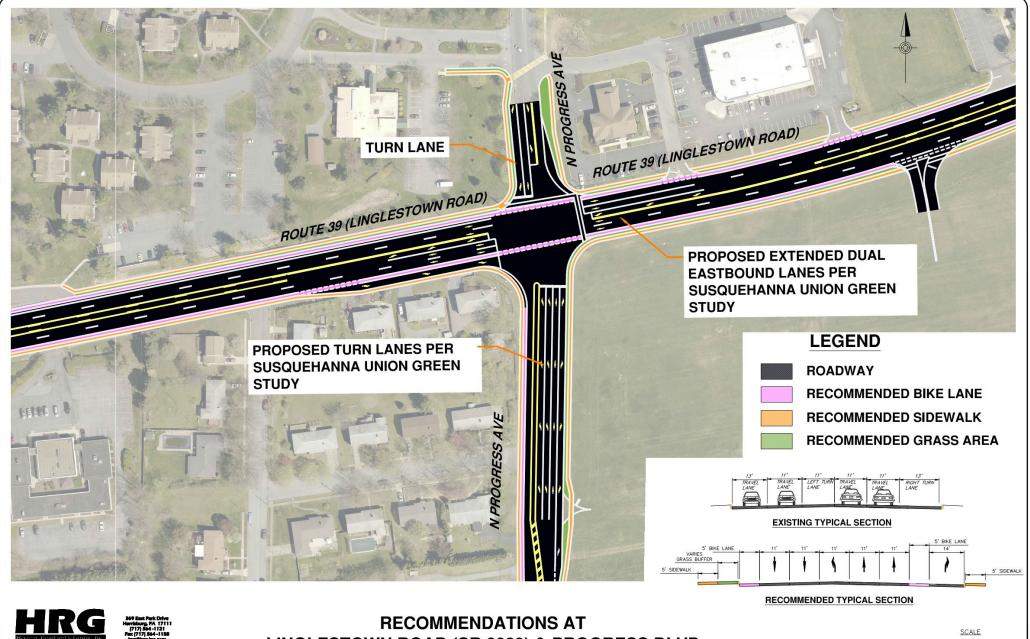


BUILDING RELATIONSHIPS. DESIGNING SOLUTIONS.

Route 39 and 743 Corridor Land Use & Transportation Study

Dauphin County Commissioners March 18, 2020

Questions ??



LINGLESTOWN ROAD (SR 0039) & PROGRESS BLVD

